## **BURLINGAME POINT PROJECT**

## BURLINGAME, CA

GENSLER I GENZON JANUARY 13, 2015







TOTAL SITE AREA:	789,542 gsf
TOTAL DEVELOPMENT:	767,000 gsf

ENTITLED AREA CALCULATIONS AND PARKING TABULATION

**TOTAL SITE AREA: TOTAL DEVELOPMENT:** 

#### **TOTAL OFFICE:**

BLDG 1: BLDG 2: BLDG 3: BLDG 4:

#### **TOTAL AMENITIES:**

## 703,600 gsf

133,000 gsf 132,600 gsf 204,400 gsf 233,600 gsf

## 63,400 gsf

#### **TOTAL OFFICE:**

BLDG 1: BLDG 2: BLDG 3: BLDG 4:

### **TOTAL AMENITIES:**

#### **FAR 0.97**

### **ENTITLED PARKING:**

## 2,318 STALLS

(INCLUDING 24 ADA STALLS)

**FAR 0.97** 

**PROVIDED PARKING:** 

STALLS REQUIRED AFTER 10% TDM REDUCTION:

2,312 STALLS

#### **BUILDING METRICS** | AREA CALCULATIONS AND PARKING TABULATION

BURLINGAME POINT PROJECT **GENZON** Gensler

## 789,542 gsf 767,000 gsf

## 703,600 gsf

133,000 gsf 132,600 gsf 204,400 gsf 233,600 gsf

## 63,400 gsf

#### 2,318 STALLS (INCLUDING 50 ADA STALLS)

## **SITE PLAN**

#### ENTITLED SITE PLAN



- CAR-FREE, PEDESTRIAN PROMENADE
- PUBLIC ORIENTED CAMPUS

PROPOSED SITE PLAN



# ... A PLACE INSPIRED BY THE BAY...

## DESIGN FOR **PEOPLE**

- CREATE MEMORABLE EXPERIENCES
- RESPOND TO HUMAN SCALE
- PEDESTRIAN FRIENDLY
- AMENITY RICH SPACES

## DESIGN FOR PUBLIC

- CONNECT TO LOCAL RECREATION
- AMPLIFY SOCIAL REALM
- ENHANCE BAY TRAIL AND ECOLOGY
- SHORELINE OPEN SPACE

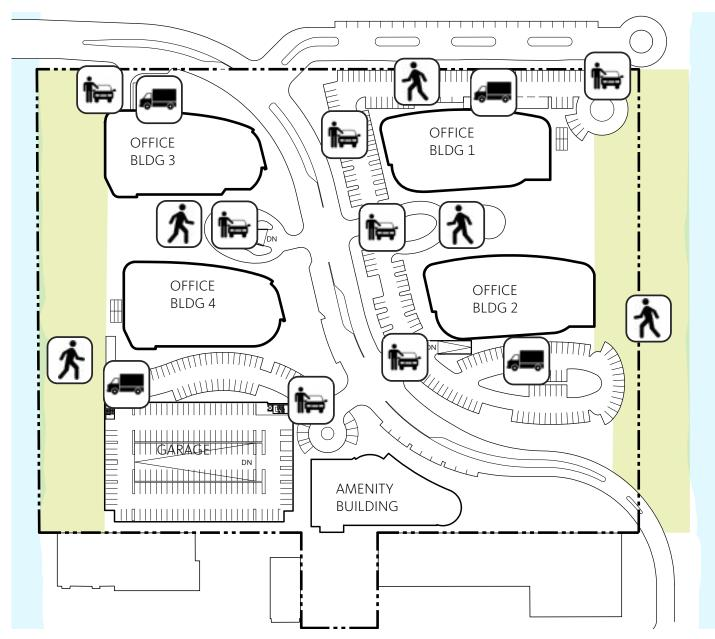
# DESIGN FOR **TENANTS**

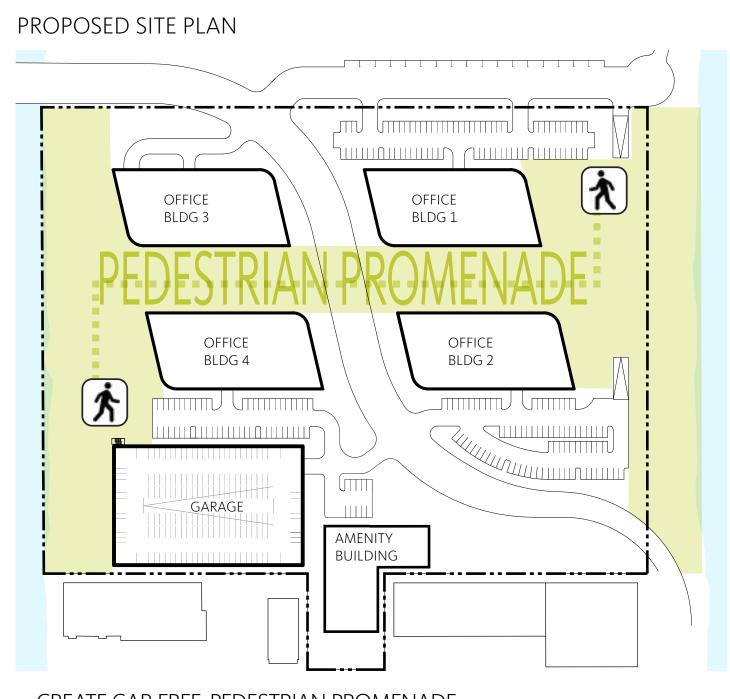


 MEET WORLD CLASS MARKET DEMANDS CREATE DESIRABLE WORKPLACE EXPERIENCE PROVIDE IDENTITY THROUGH DESIGN

## **DESIGN FOR PEOPLE:** Create Pedestrian Promenade

ENTITLED SITE PLAN





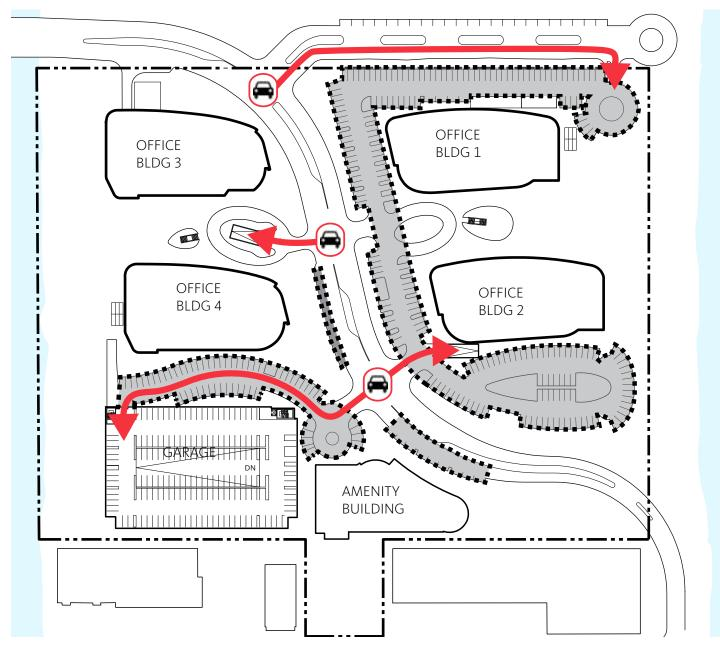
- CREATE CAR-FREE, PEDESTRIAN PROMENADE
- CONNECT BUILDINGS WITH GREEN, OPEN SPACE

## **SITE PLAN**

ROMENADE EN, OPEN SPACE

## **DESIGN FOR PEOPLE:** Reduce Surface Asphalt:

ENTITLED SURFACE PARKING

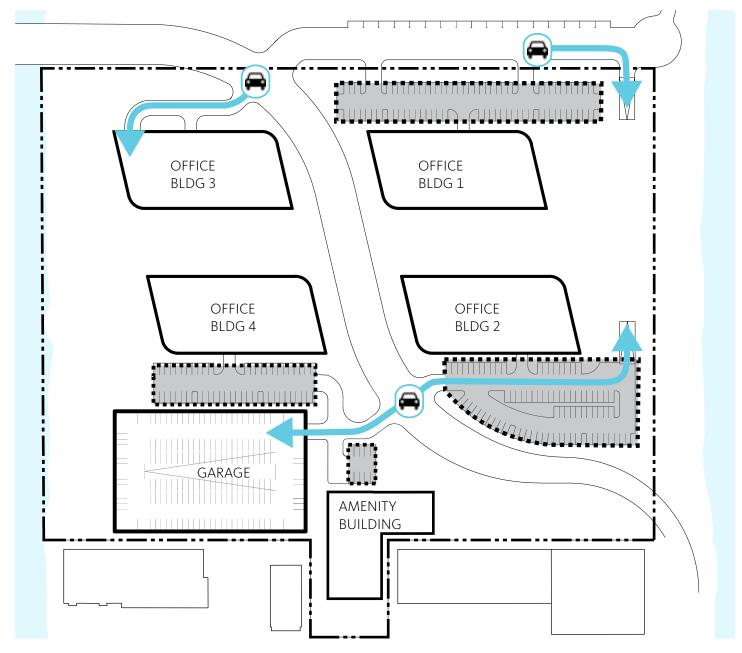


- 114,000 SF ASPHALT
- 220 SURFACE PARKING SPACES

**SITE PLAN** | SURFACE & BASEMENT PARKING ACCESS

BURLINGAME POINT PROJECT **GENZON** Gensler

PROPOSED SURFACE PARKING

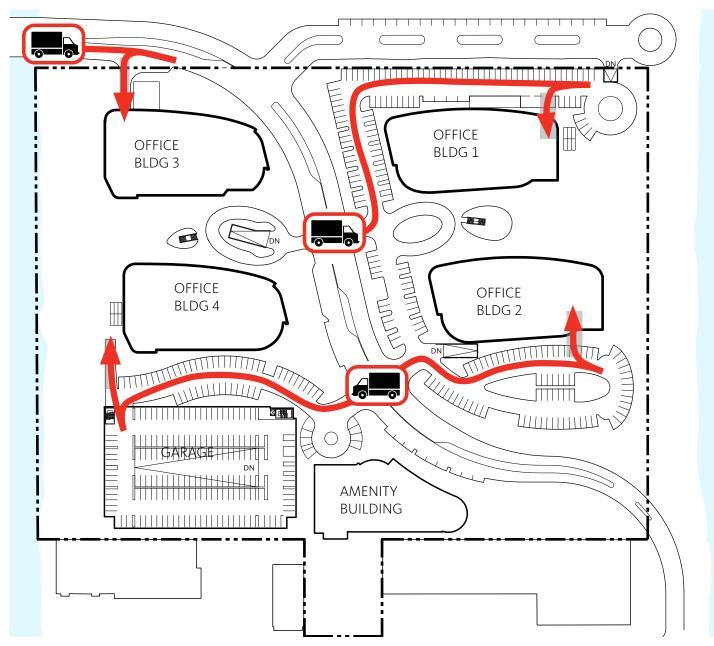


- 73,000 SF ASPHALT (36% REDUCTION)
- 211 SURFACE PARKING SPACES
- MORE EFFICIENT PARKING = MORE OPEN SPACE
- TRAFFIC CALMING MEASURES RETAINED

# ACCESS TO PARKING THROUGH ENTITLED SIGNALIZED INTERSECTIONS

## **DESIGN FOR PEOPLE:** Move Loading Docks Away from Pedestrian Promenade

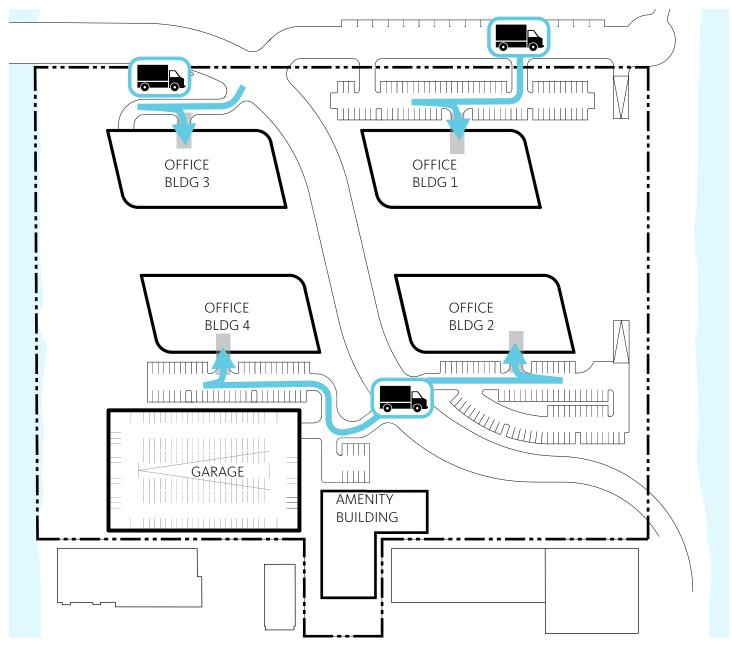
ENTITLED LOADING ACCESS



## **SITE PLAN** | LOADING DOCK ACCESS

BURLINGAME POINT PROJECT GENZON Gensler

#### PROPOSED LOADING ACCESS

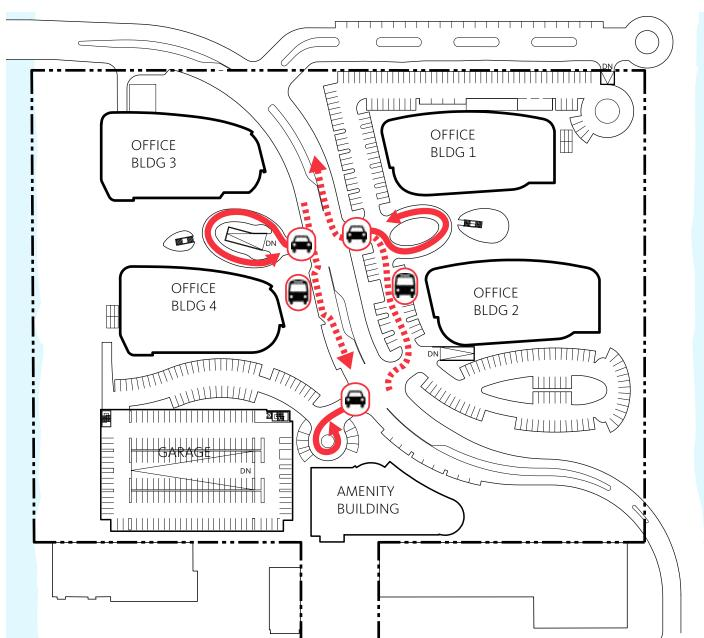


- SEPARATE SERVICE TRUCKS FROM PEDESTRIAN PROMENADE
- ACCESS THROUGH ENTITLED SIGNALIZED INTERSECTIONS
- CREATE DIRECT PATH TO LOADING DOCK

DM PEDESTRIAN PROMENADE IGNALIZED INTERSECTIONS ING DOCK

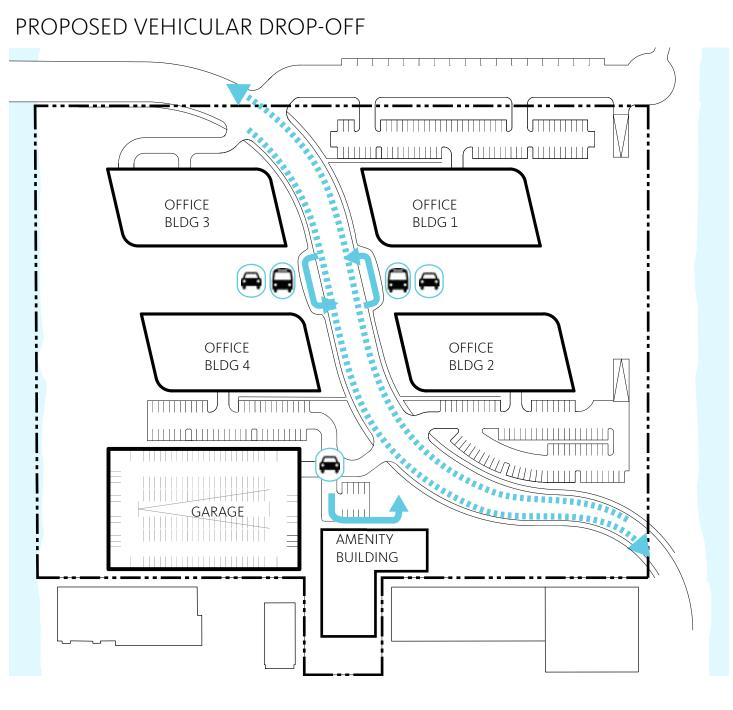
## **DESIGN FOR PEOPLE:** Intuitive Passenger Drop-off Locations

ENTITLED VEHICULAR DROP-OFF



**SITE PLAN** | PASSENGER DROP-OFFS & BUS STOP

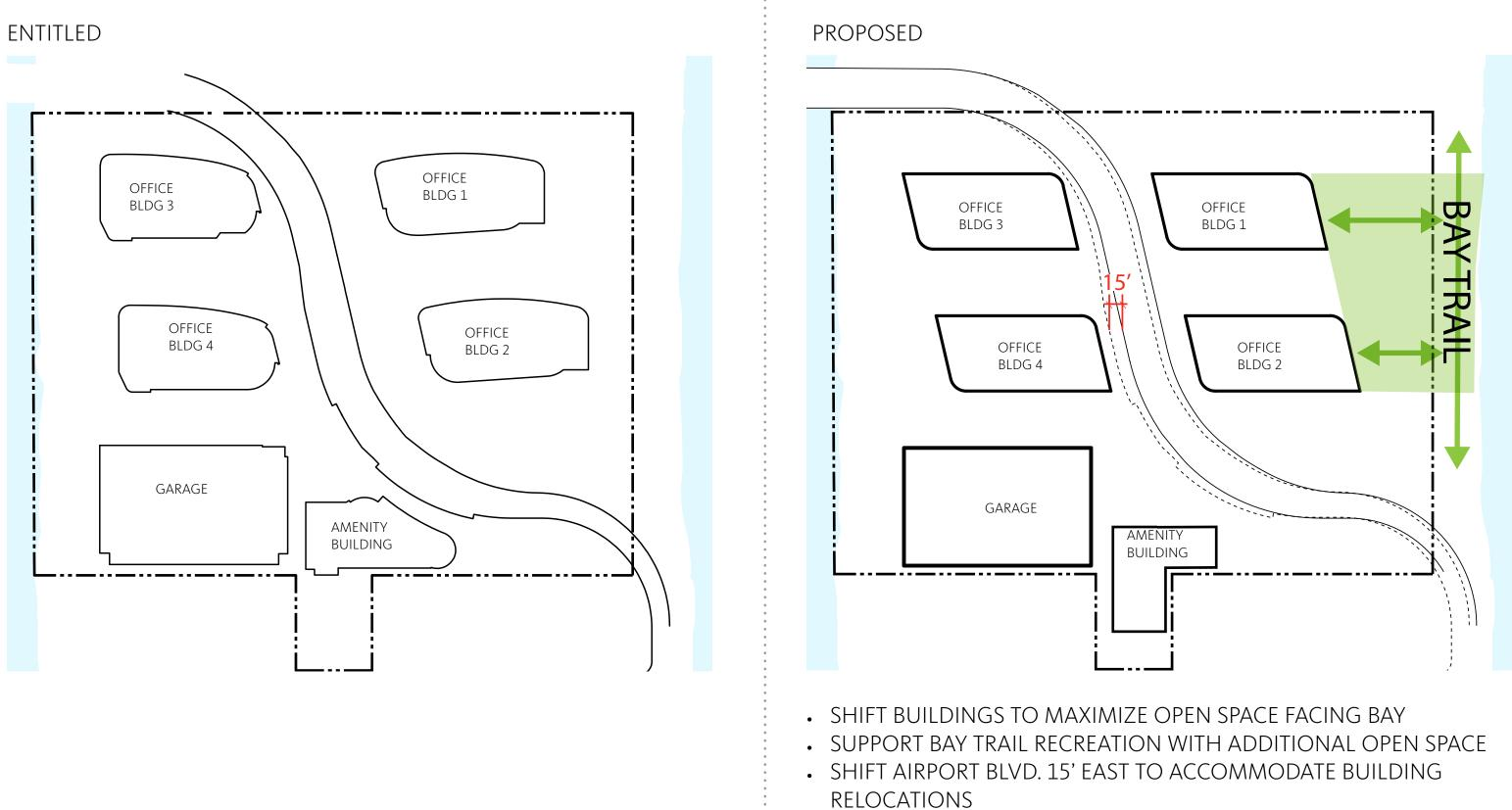
BURLINGAME POINT PROJECT GENZON Gensler



- INTUITIVE + SIMPLE DROP-OFF LOCATIONS
- MORE EFFICIENT TRAFFIC FLOW
- DROP-OFF LOCATIONS DIRECTLY ACCESSES PEDESTRIAN
  PROMENADE

LOCATIONS V LY ACCESSES PEDESTRIAN

## **DESIGN FOR PUBLIC:** Increase Open Space



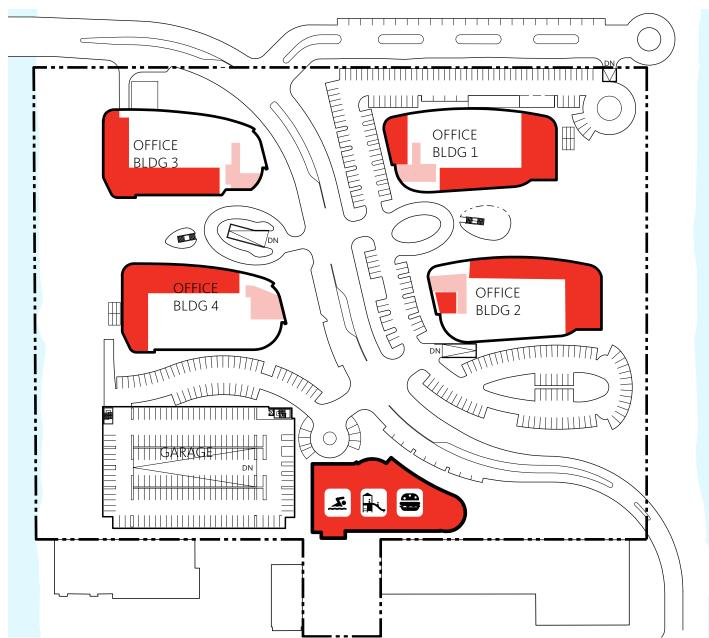
**MASSING** | BUILDING LOCATION

BURLINGAME POINT PROJECT GENZON Gensler

#### MAINTAIN APPROVED BUILDING HEIGHTS

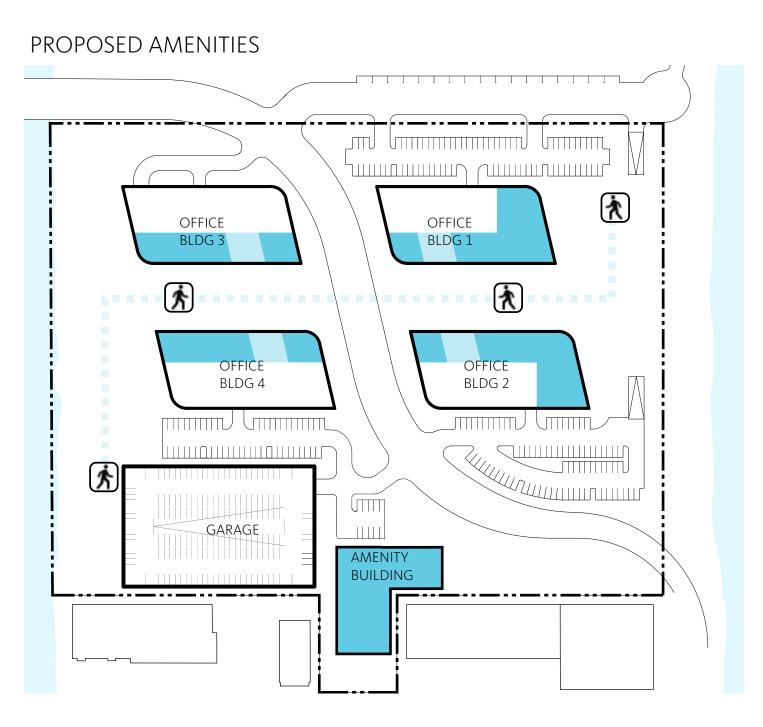
## **DESIGN FOR PUBLIC:** Orient Amenities to Activate Pedestrian Promenade

ENTITLED AMENITIES



## **BUILDING** | AMENITIES

BURLINGAME POINT PROJECT GENZON Gensler

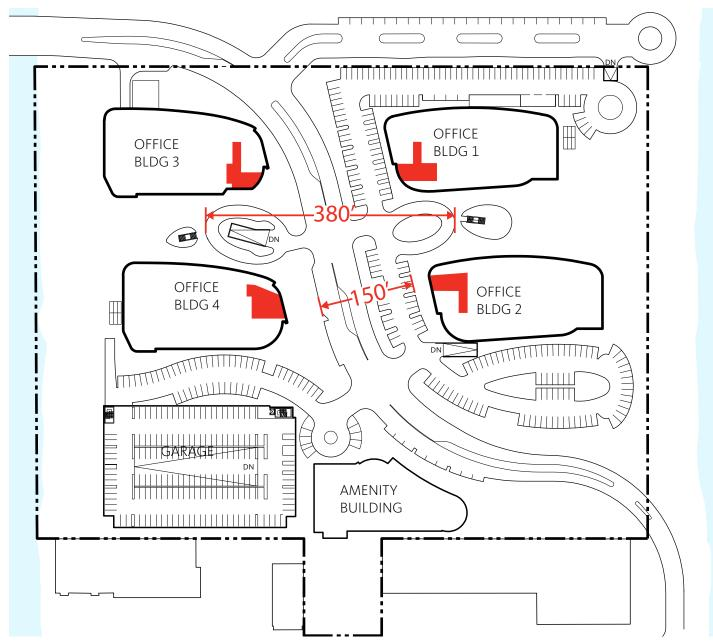


RETAIL, FOOD AND PERSONAL SERVICES

## • REORIENT ENTITLED AMENITIES: FITNESS CENTER, CAFE, DAY CARE,

## **DESIGN FOR TENANT:** Improved Lobby Relationships to Promenade & Airport Blvd.

ENTITLED LOBBIES



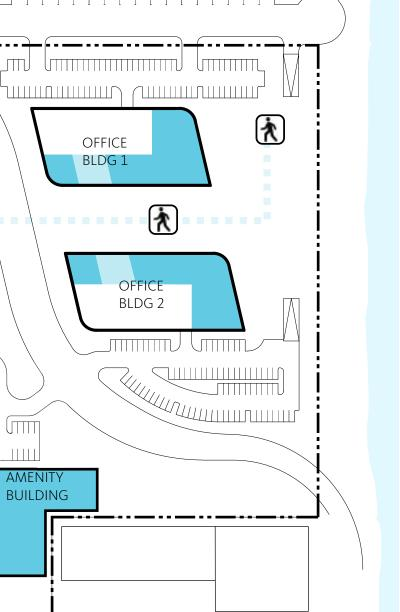
**PROPOSED LOBBIES** OFFICE BLDG 3 (大) OFFICE BLDG 4 六 GARAGE

- ORIENT LOBBIES TO PEDESTRIAN PROMENADE
- CREATE LOBBY NETWORK FOR A COHERENT CAMPUS
- PARKING

#### BURLINGAME POINT PROJECT GENZON Gensler

**BUILDING** | LOBBY

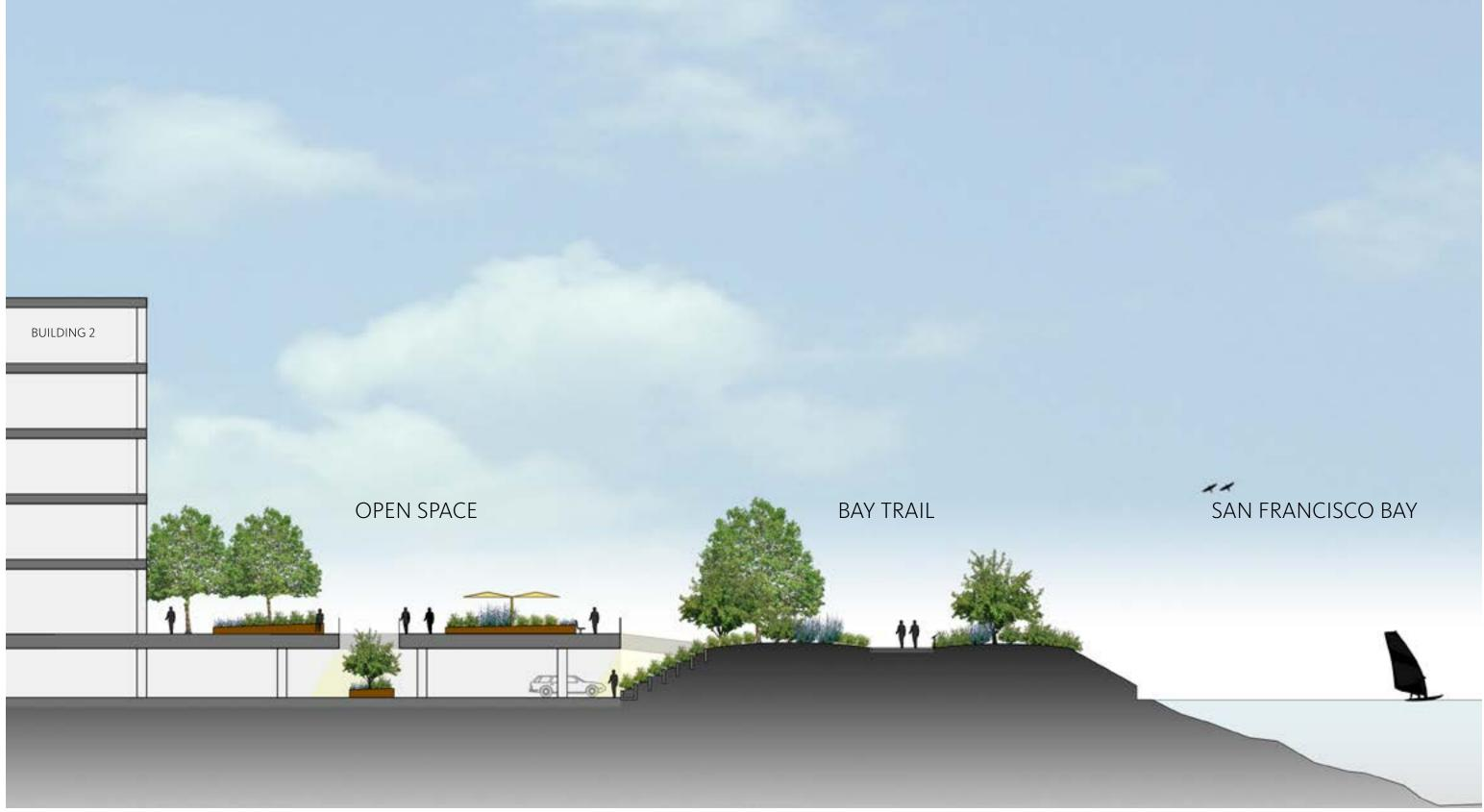
# ENHANCE BUILDING ORIENTATION TO STREET BY RELOCATING



## LANDSCAPE DESIGN: Site Plan



## LANDSCAPE DESIGN: Bay Front Site Section






## LANDSCAPE DESIGN: Tree Palette





**Biship Pine** Pinus muricata



**Torrey Pine** Pinus torreyana



Acer macrophyllum

**Fan Palm** Washingtonia filibusta



**Cajeput Tree** Melaleuca quinquenervia



**Strawberry Tree** Arbutus unedo



Holly Oak Quercus ilex

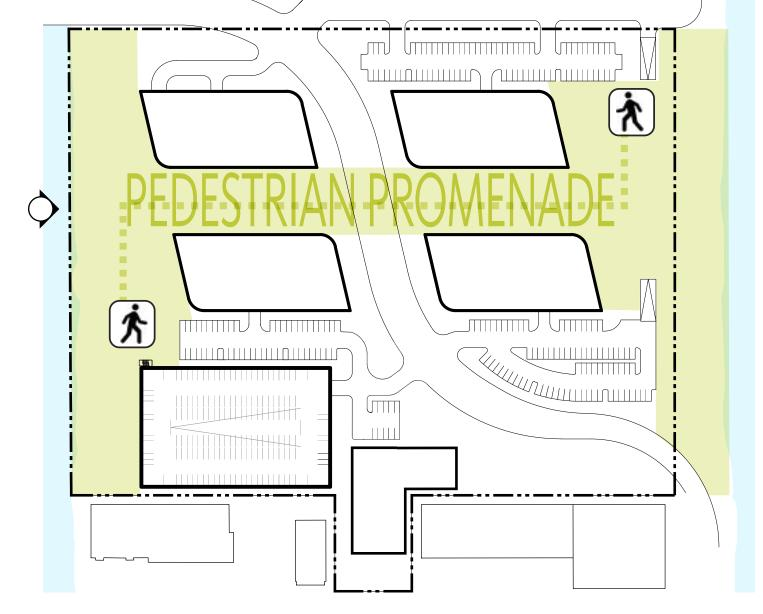


Western Redbud Cercis occidentalis

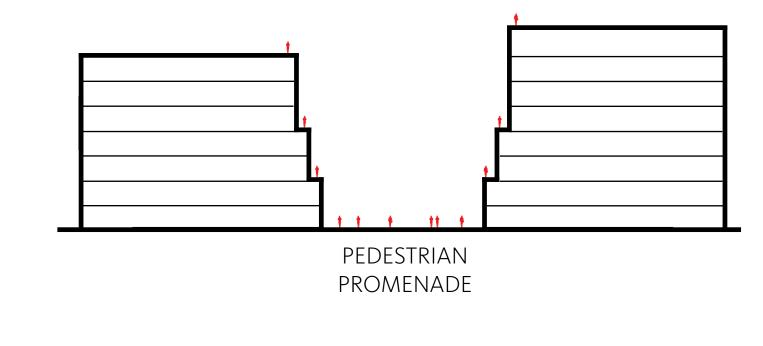


**London Plane Tree** Platanus acerifolia columbia

#### CAR-FREE, PEDESTRIAN PROMENADE

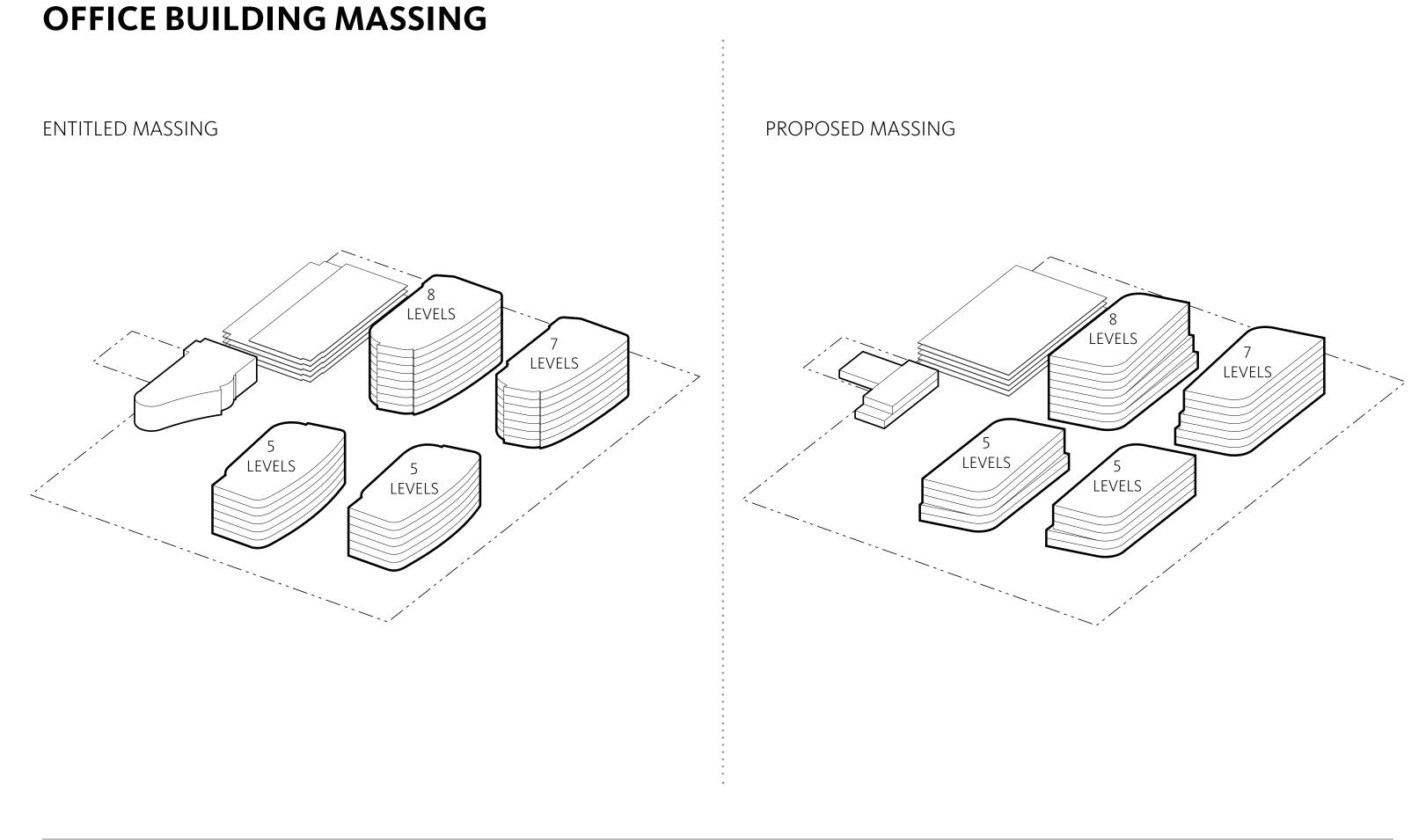


BUILDING SETBACKS ACTIVATE PEDESTRIAN PROMENADE

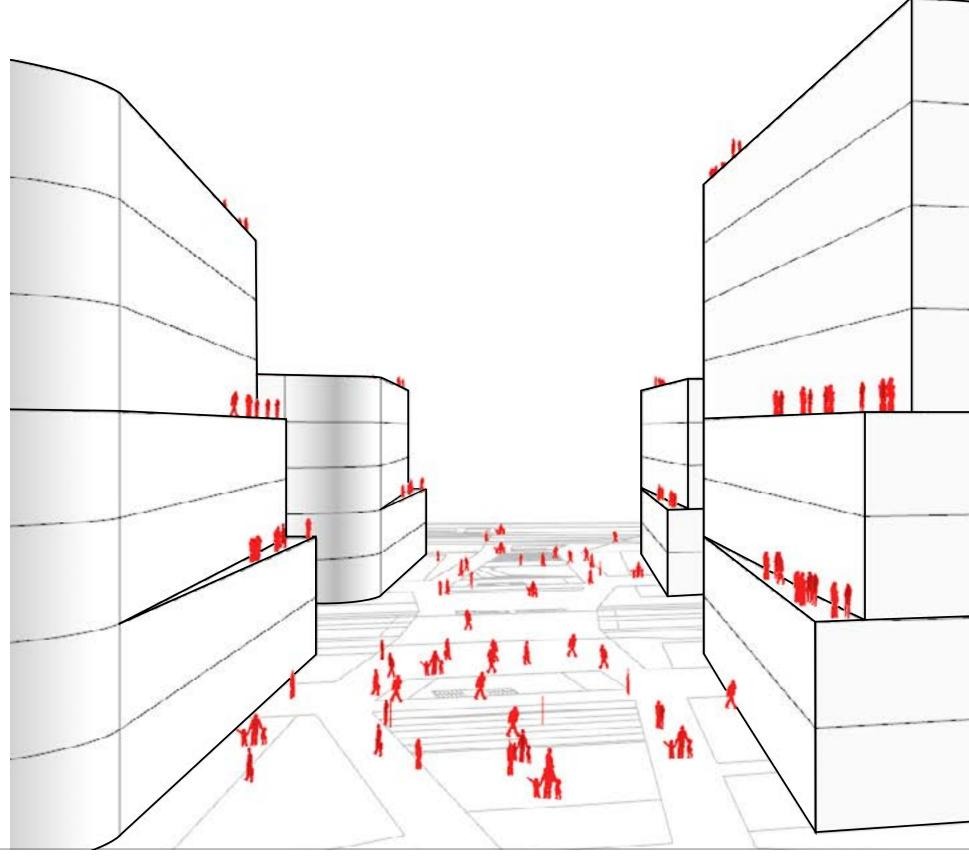


## **OFFICE BUILDING MASSING:** Setbacks Activate Pedestrian Promenade

#### OPEN TO DAYLIGHT AND VIEWS PROVIDE OUTSIDE TERRACE AMENITY TO TENANT ESTABLISH PEDESTRIAN SCALE STREET WALL



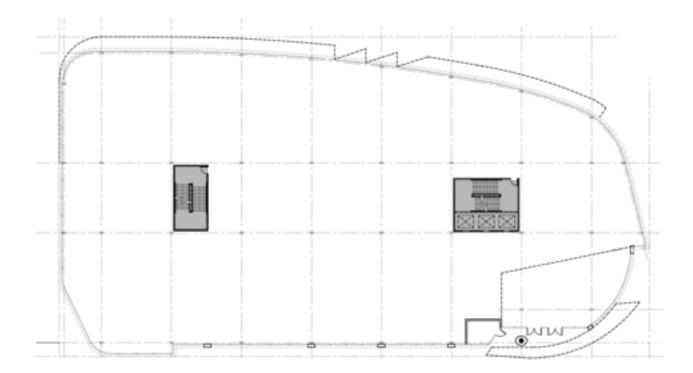
## **OFFICE BUILDING MASSING:** Setbacks Activate Pedestrian Promenade



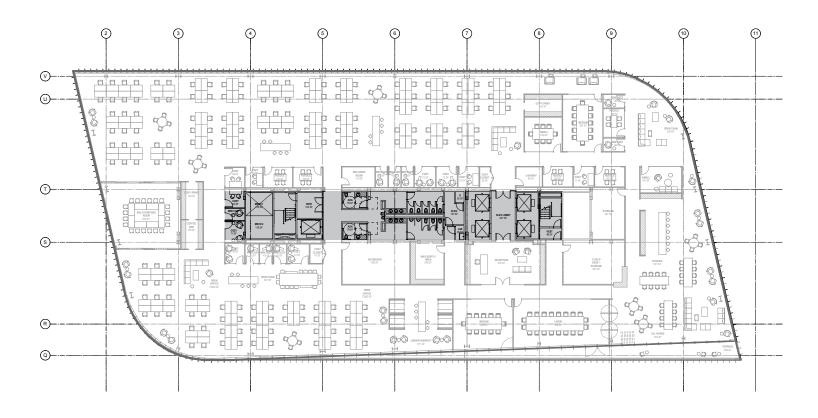
1990	40.005		-
1000			
		-	-
		-	
_			
-		-	
	_		
		_	
		_	
		_	

## **DESIGN FOR TENANT:** Attract World-Class Tenant

#### ENTITLED CORE



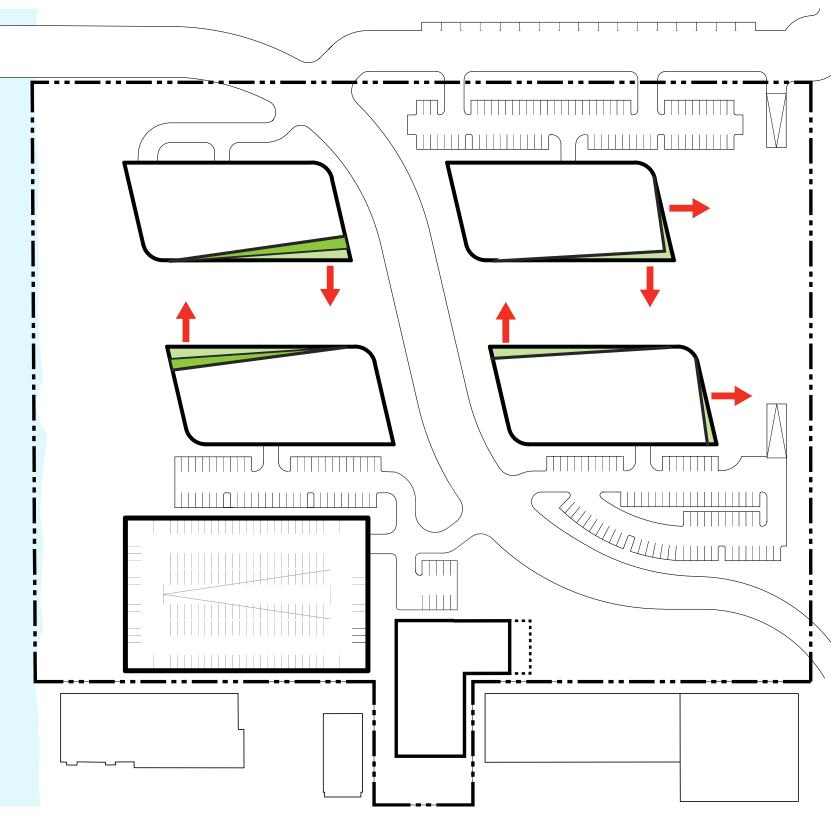
#### PROPOSED CORE



- UPDATE FLOOR PLANS TO MEET MARKET DEMANDS
- INCREASE WORKPLACE PLANNING EFFICIENCY
- OFFER FLEXIBLE WORKPLACE LAYOUT
- PROVIDE INDOOR & OUTDOOR WORKSPACE

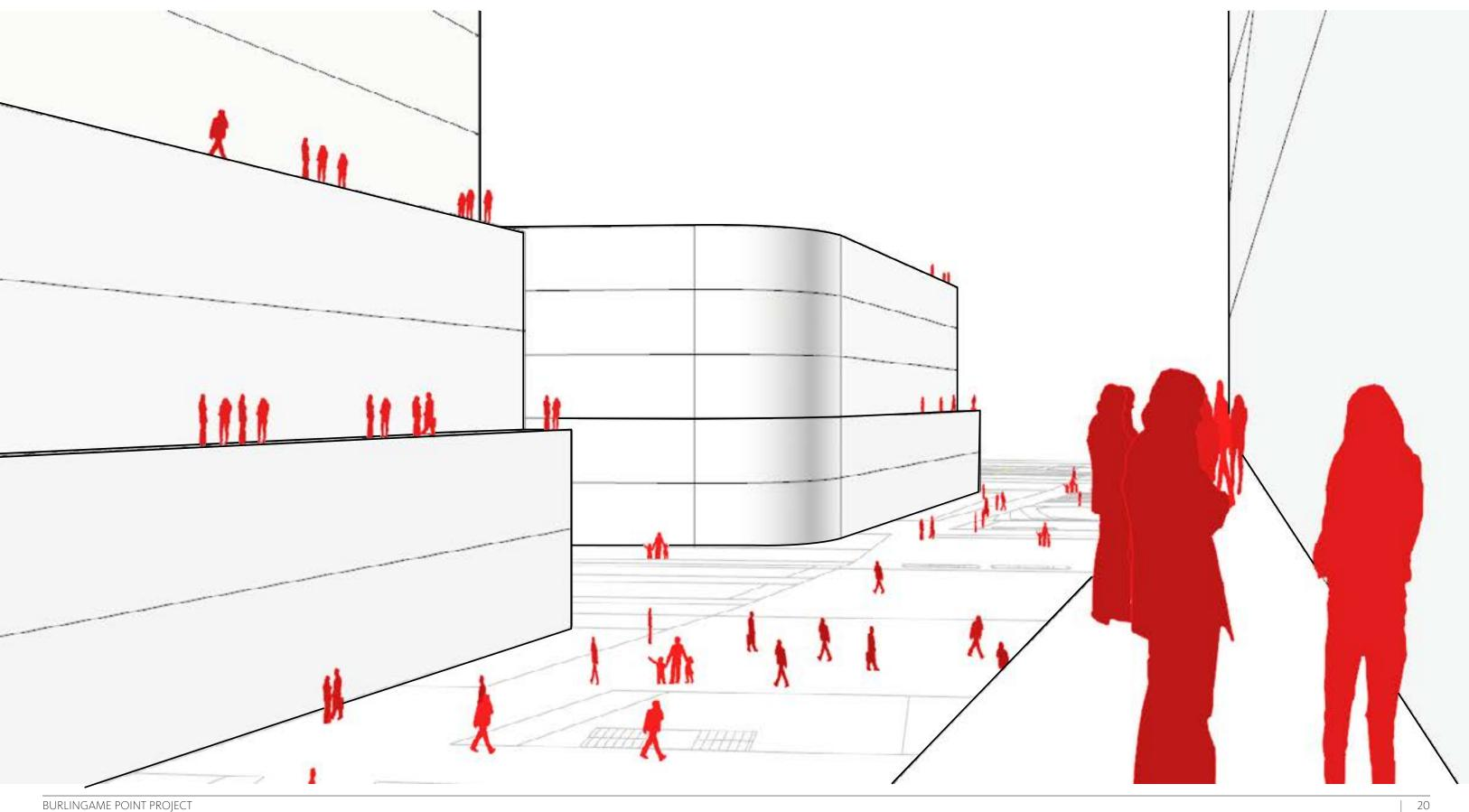
#### T MARKET DEMANDS ING EFFICIENCY AYOUT R WORKSPACE

## **OFFICE BUILDING MASSING:** Terraces Activate the Length of Pedestrian Promenade





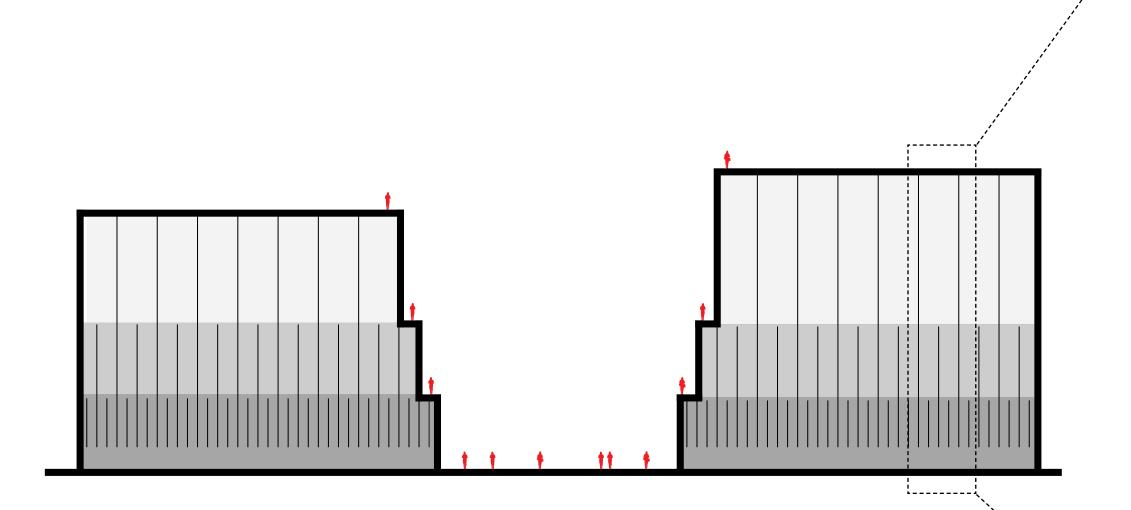
## **OFFICE BUILDING MASSING:** Terraces Activate the Length of Pedestrian Promenade




# ...INFORMED BY LIGHT AND WATER...



## **DESIGN CONCEPT:** Informed by Light and Water



- PROVIDE SUN-SHADING DEVICE WHILE MAXIMIZING VIEWS
- VARY SPACING TO EMPHASIZE BUILDING MASSING
- BALANCE ENERGY REQUIREMENTS WITH DAYLIGHT & VIEWS



## PEDESTRIAN PROMENADE EXPERIENCE



## LOBBY EXPERIENCE



## **TERRACE EXPERIENCE**



## **ROOFTOP EXPERIENCE**



#### ENTITLED DESIGN



#### PROPOSED DESIGN



## **Pedestrian Promenade**

#### ENTITLED DESIGN



#### PROPOSED DESIGN



### **Pedestrian Promenade**

#### ENTITLED DESIGN



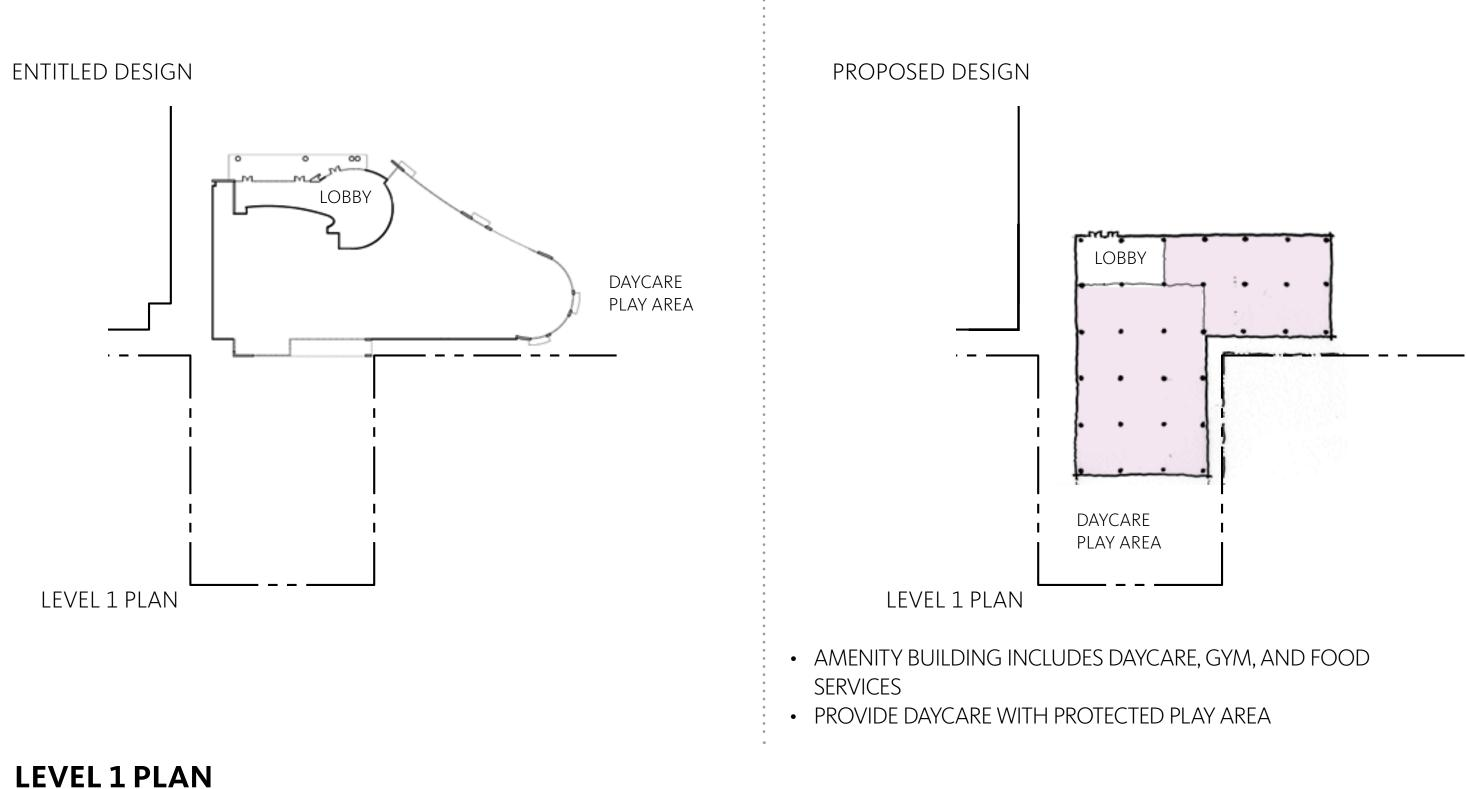
#### PROPOSED DESIGN



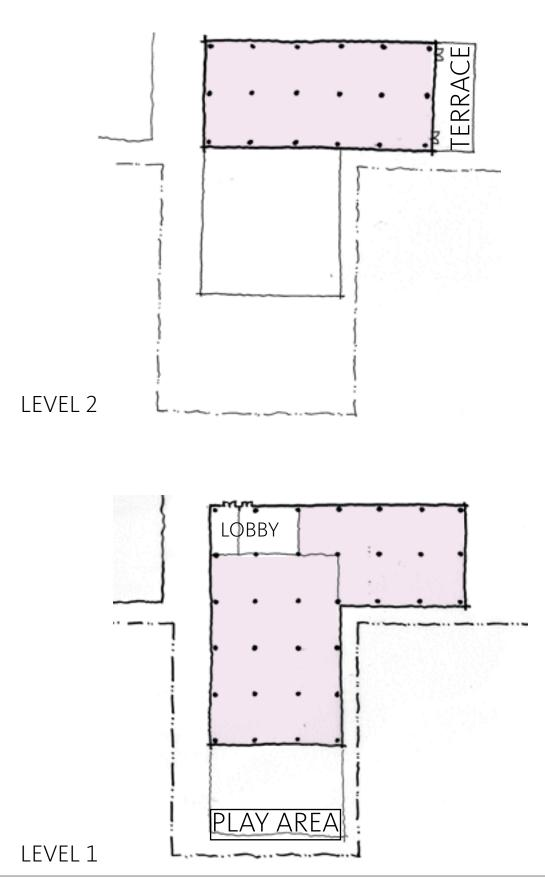
## Airport Boulevard

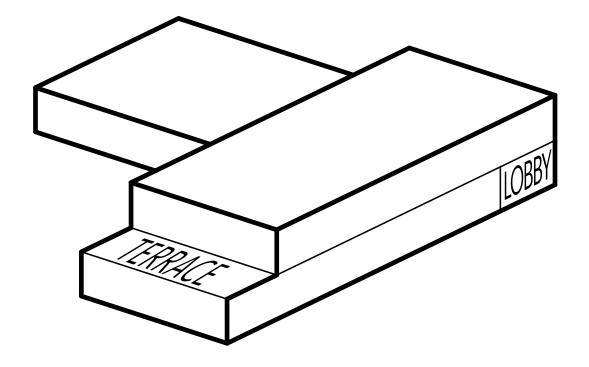


## **AMENITY BUILDING DESIGN**



## AMENITY BUILDING DESIGN





- PROVIDE PUBLIC TERRACE
- MAXIMIZE COYOTE POINT VIEWS

## **AMENITY BUILDING DESIGN**



## **PARKING DESIGN**

#### **ENTITLED PARKING**

SURFACE PARKING BASEMENT PARKING

PARKING STRUCTURE

200	STALLS
1,151	STALLS
965	STALLS

**ENTITLED PARKING** 

(INCLUDING 24 ADA STALLS)

2,316 STALLS

## PROPOSED PARKING

SURFACE PARKING BASEMENT PARKING PARKING STRUCTURE

#### **PROVIDED PARKING**

(INCLUDING 50 ADA STALLS)

STALLS REQUIRED AFTER 10% TDM REDUCTION:

2,312 STALLS


**PARKING METRICS** 

BURLINGAME POINT PROJECT GENZON Gensler 198 STALLS869 STALLS1,249 STALLS

#### 2,316 STALLS

ING

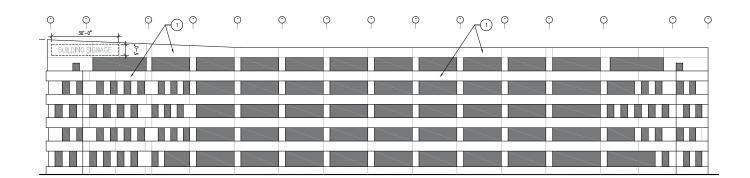
## **GARAGE DESIGN:** Capture Light & Water in Facade



## PARKING STRUCTURE

## **GARAGE MASSING**

ENTITLED DESIGN



#### PROPOSED DESIGN



- 57' BUILDING MASS HEIGHT
- 67' 6" TO TOP OF ELEVATOR TOWER

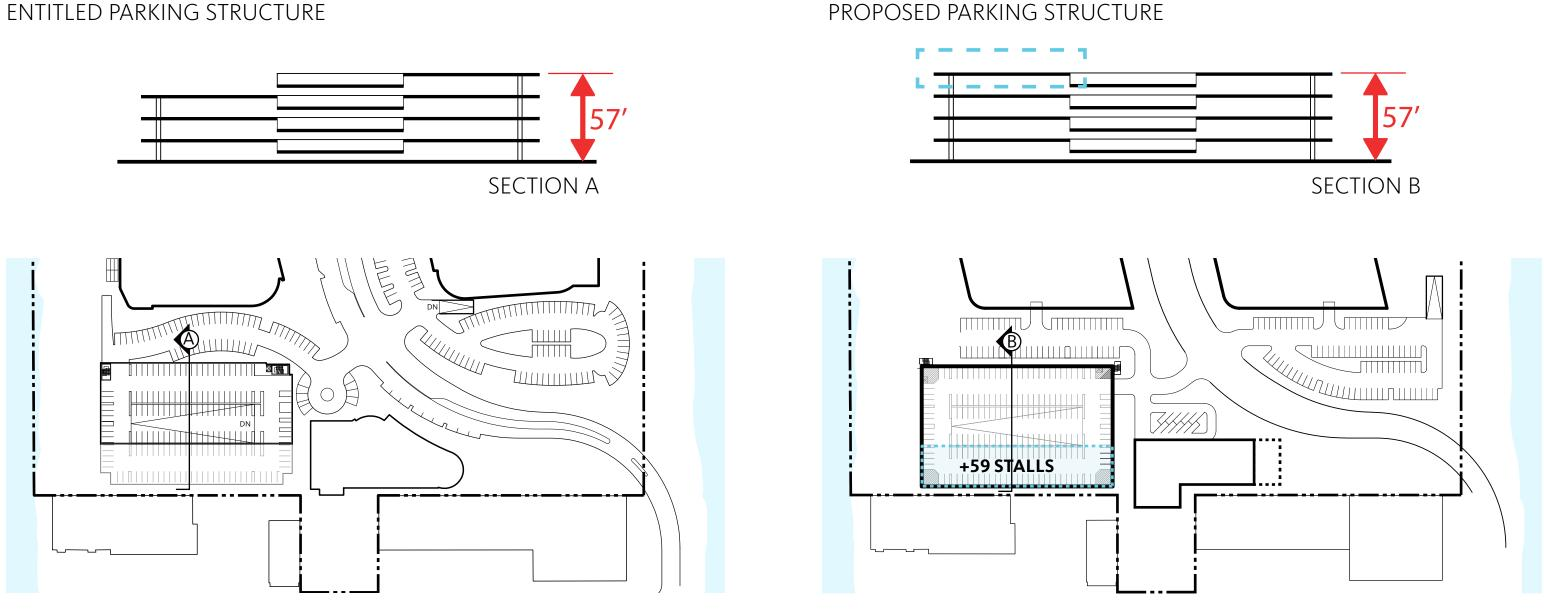
## PARKING STRUCTURE

BURLINGAME POINT PROJECT GENZON Gensler

- 57' BUILDING MASS HEIGHT
- 71' 10" TO TOP OF ELEVATOR TOWER

#### IT OR TOWER

## **DESIGN FOR PUBLIC:** Refine Parking Garage



ENTITLED PARKING COUNT

• 5 LEVEL PARKING STRUCTURE

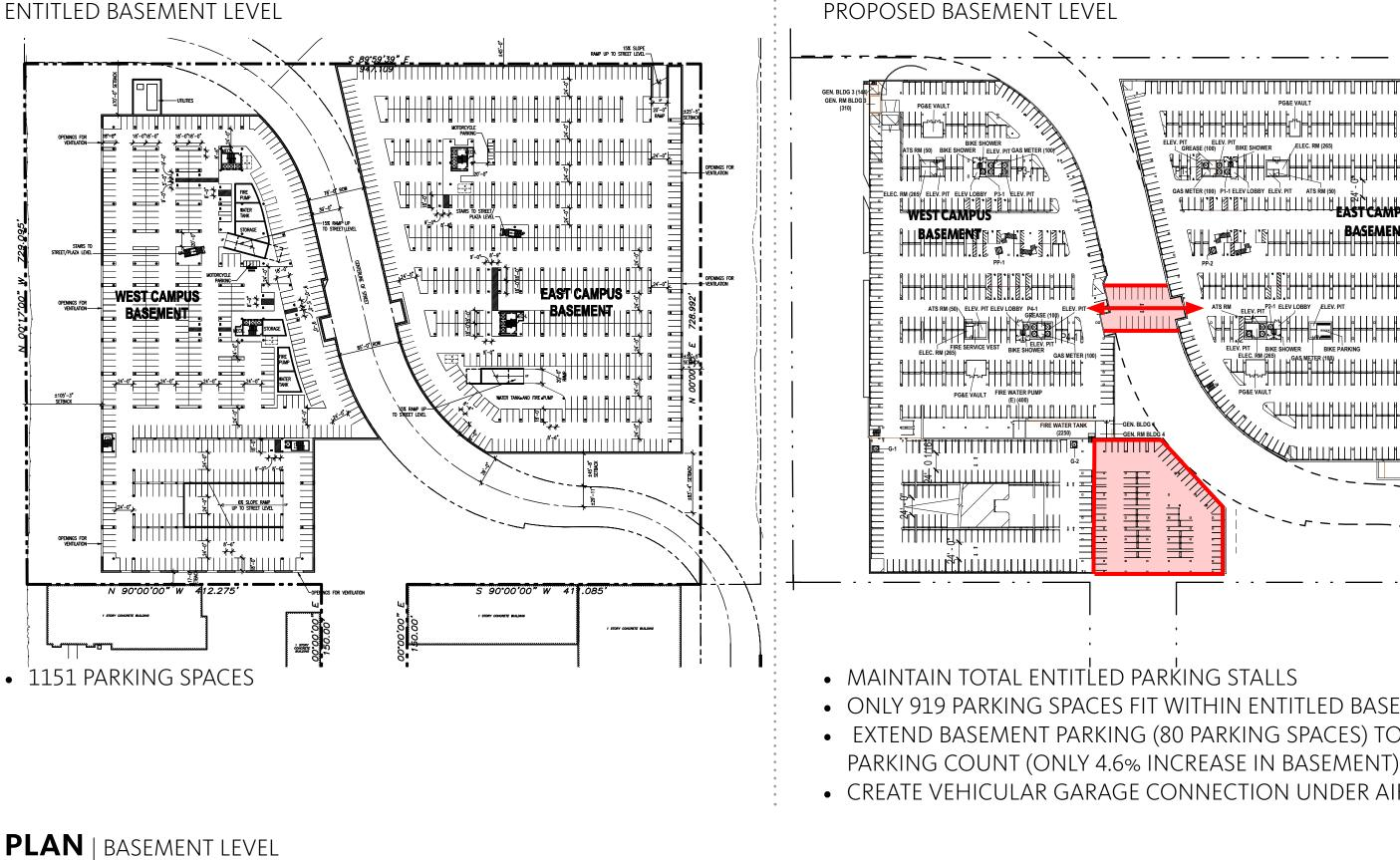
## **PARKING STRUCTURE**



COMPLETE LEVEL 5 OF PARKING STRUCTURE TO MAINTAIN

## **DESIGN FOR PUBLIC:** Refine Parking Layout

ENTITLED BASEMENT LEVEL



BURLINGAME POINT PROJECT Gensler

# ELEV. PIT ELEV. PIT ELEV. PIT ELEV. PIT ELEV. PIT BIKE SHOWER BIKE PARKING ELEC. RM (255) GAS METER (100) PGAE VAULT

ONLY 919 PARKING SPACES FIT WITHIN ENTITLED BASEMENT AREA EXTEND BASEMENT PARKING (80 PARKING SPACES) TO MAINTAIN • CREATE VEHICULAR GARAGE CONNECTION UNDER AIRPORT BLVD.

## **GARAGE DESIGN**



## **PEDESTRIAN PROMENADE**



# THANK YOU

